

## $\mathbf{O}$

## **APPENDIX 7-2**

SURVEY SITE LOCATIONS MAPS

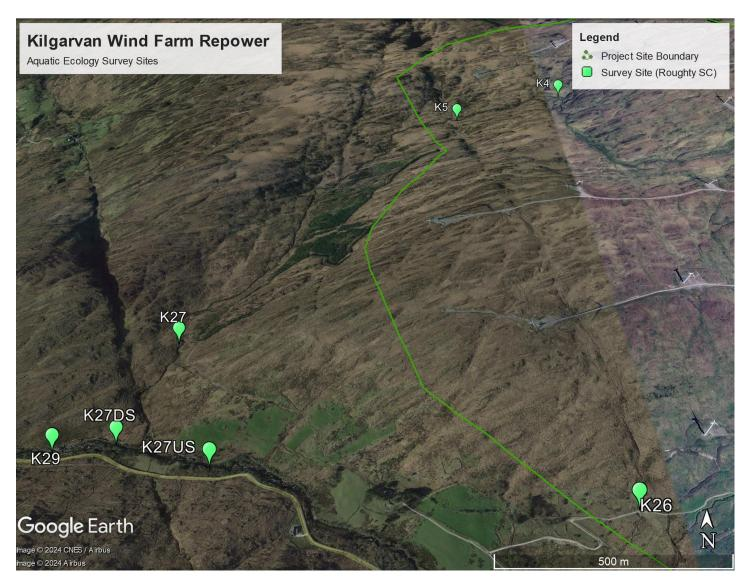


Figure A2-1 Aquatic Survey Sites - Roughty Sub-catchment (Thureehouma tributary)

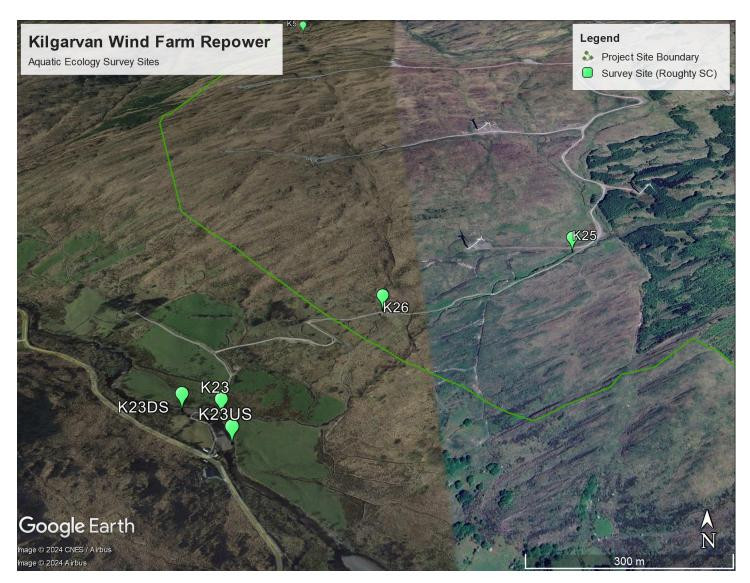


Figure A2-2 Aquatic Survey Sites - Roughty Sub-catchment (Lettercannon tributary)



Figure A2-3 Aquatic Survey Sites - Roughty Sub-catchment (Upper Glanlee tributary)

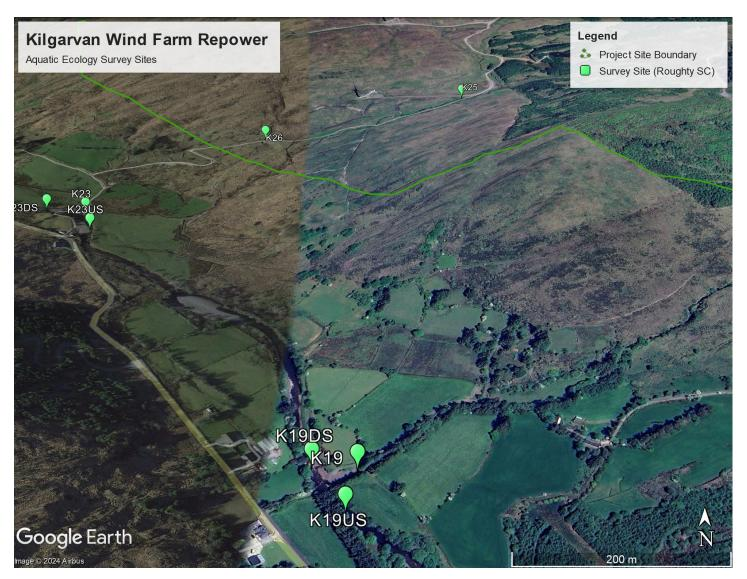


Figure A2-4 Aquatic Survey Sites - Roughty Sub-catchment (Lower Glanlee tributary)

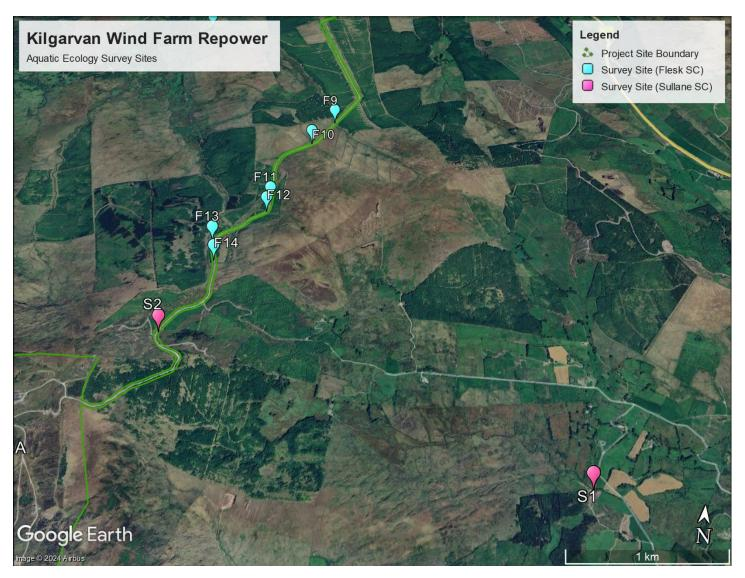


Figure A2-5 Aquatic Survey Sites - Flesk and Sullane Sub-catchment



Figure A2-6 Aquatic Survey Sites - Flesk Sub-catchment